

-MARTIN LUTHER KING JR




Martin Luther King Jr. Drive Improvements











Why You Are Here Today



How you can help:

- Provide feedback on the potential improvements
- Allow us to answer any questions or concerns that you may have

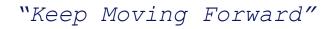




Previous Studies and Plans



- Martin Luther King, Jr. Drive Corridor Transportation Study, 2005
- West Lake MARTA Station LCI Study, 2006
- Vine City/Washington Park LCI Study, 2009
- Atlanta Beltline Subarea 10 Master Plan, 2010
- Connect Atlanta Plan, 2008 & 2013 Progress Report
- Cycle Atlanta: Phase 1.0 Study, 2013
- Proctor Creek Greenway, 2013
- Atlanta Beltline/Atlanta Streetcar System Plan, 2014







Vision & Guiding Principles



- Provide mobility throughout the entire corridor including accommodating regional trips without degrading local trips
- Incorporate a full range of multi-modal transportation options, address safety issues and maximize the use of public transportation
- imes Recognize and preserve the historic and cultural significance of the corridor
 - Be consistent with previous and ongoing planning and project development efforts
- Propose improvements that are realistic, feasibility and able to be implemented
- imes Encourage future development and revitalization in the corridor





Project Status



Completed

- Site visits
- Review of previous plans
- Existing conditions & environmental screening
- Traffic data collection & analysis
- Stakeholder interviews

By end of 2014

• Review public comments and feedback and incorporate into the project where possible.

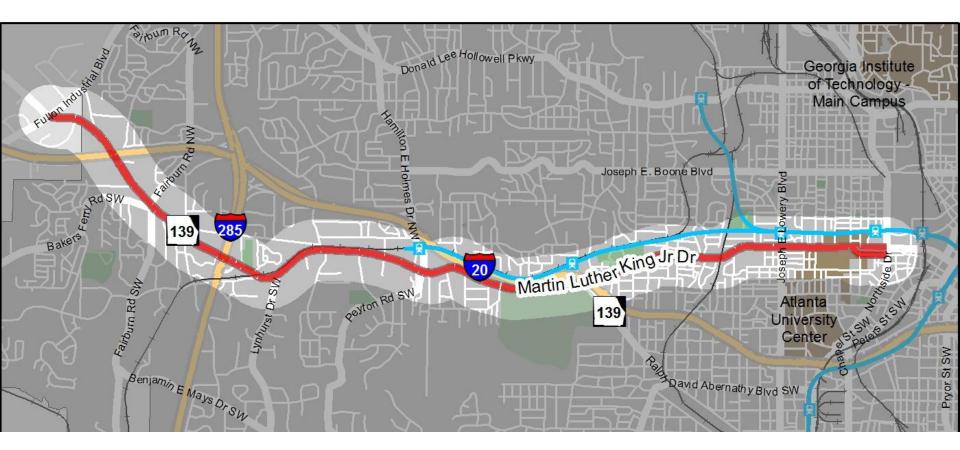
Early 2015

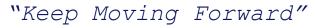
- Finalize short-term improvements concepts w/ costs
- Finalize long-term vision/master plan
- Present final concepts to public & City Council















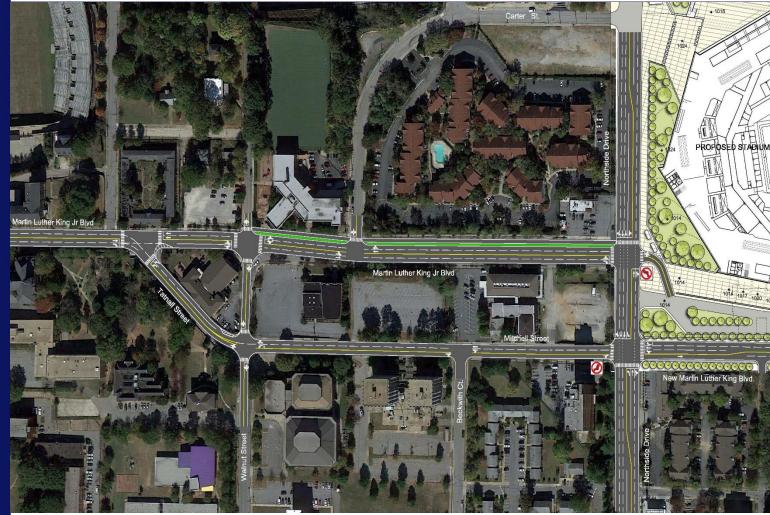
Potential Short-Term Improvements





Potential Short-Term Improvements Re-route MLK Dr / Complete Street Project








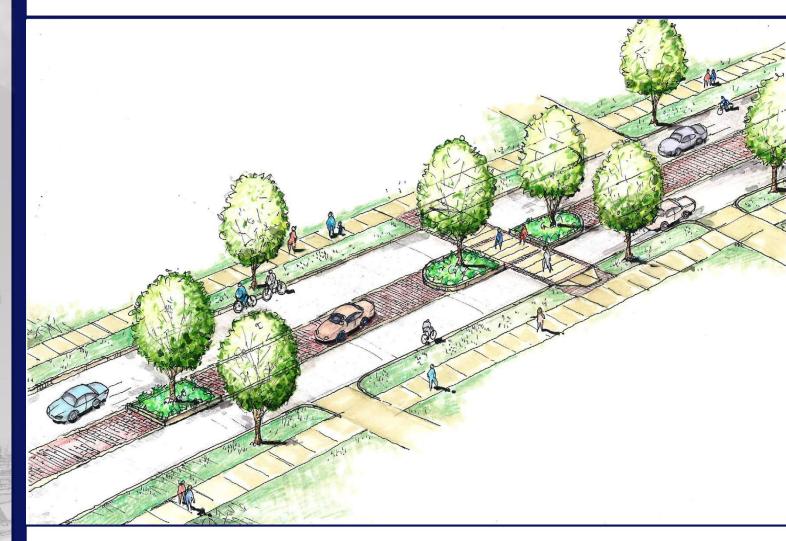


Potential Short-Term Improvements Road Diet in Four Lane Sections



















Potential Short-Term Improvements Historical Signage and Markers









Potential Long-Term Concepts







Possible Streetscape Improvements



Residential Area







ARCADIS ARCADIS A Joint Venture

Residential Area





Possible Streetscape Improvements

A Joint Venture

Mixed Area (Commercial / Residential)





2

King

Luther

Martin

Drive

Possible Streetscape Improvements

Commercial Area





Next Steps




By end of 2014

• Review public comments and feedback and incorporate into the project where possible.

Early 2015

- Finalize short-term improvements concepts w/ costs
- Finalize long-term vision/master plan
- Present final concepts to public & City Council





Review Information & Provide Comments



- Review handouts, information boards and potential concept ideas
- Discuss and ask questions
- Provide your feedback and comments on forms provided

