November 2022

Presented by: Betty Smoot-Madison,

Mobility Planning Director

Downtown Resurfacing Project



Mayor Andre Dickens
Atlanta Department of Transportation Interim Commissioner Marsha
Anderson-Bomar

ATLDOT Goals at a Glance

These are the overall goals from the One Atlanta Strategic Transportation Plan and for the Downtown Resurfacing project

1

Take every opportunity to make Atlanta's streets safer and achieve Vision Zero

2

Make walking, bicycling and micromobility safe transportation options for more Atlantans

3

Implement bike and pedestrian improvements per Resolution 22-R-4417

Project Background

Resolution 22-R-4417 passed in City Council on 10/17/22

For purpose of resurfacing and associated street maintenance activities for downtown city hall vicinity streets

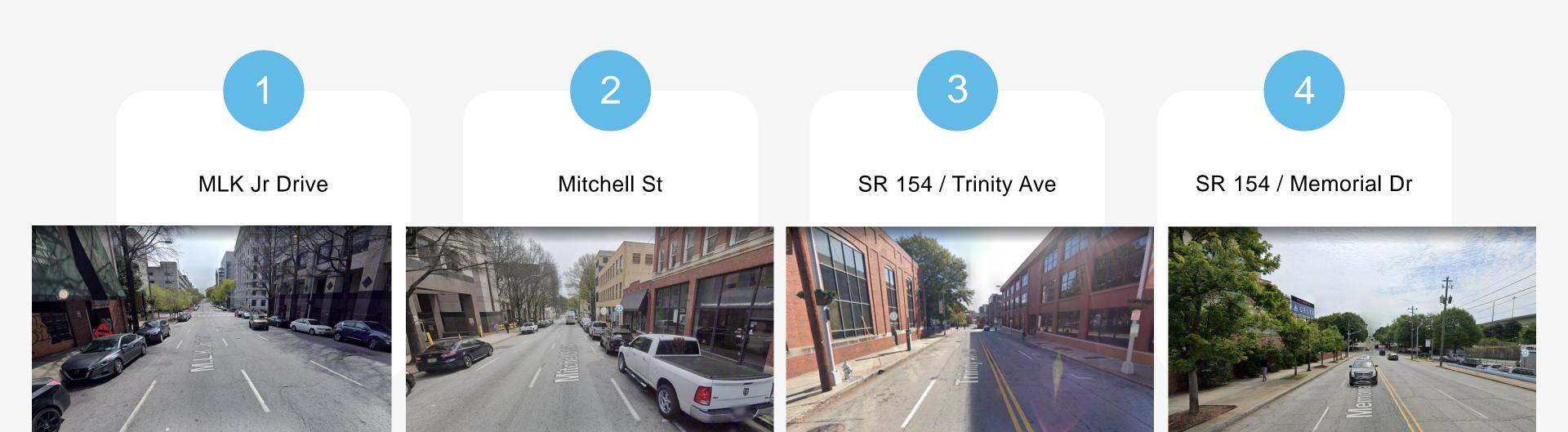
Bicycle and pedestrian improvements will be made and installed to the extent possible, with consideration given to existing transportation projects programmed and planned.

Streets included in Downtown Resurfacing Project





East/West Streets



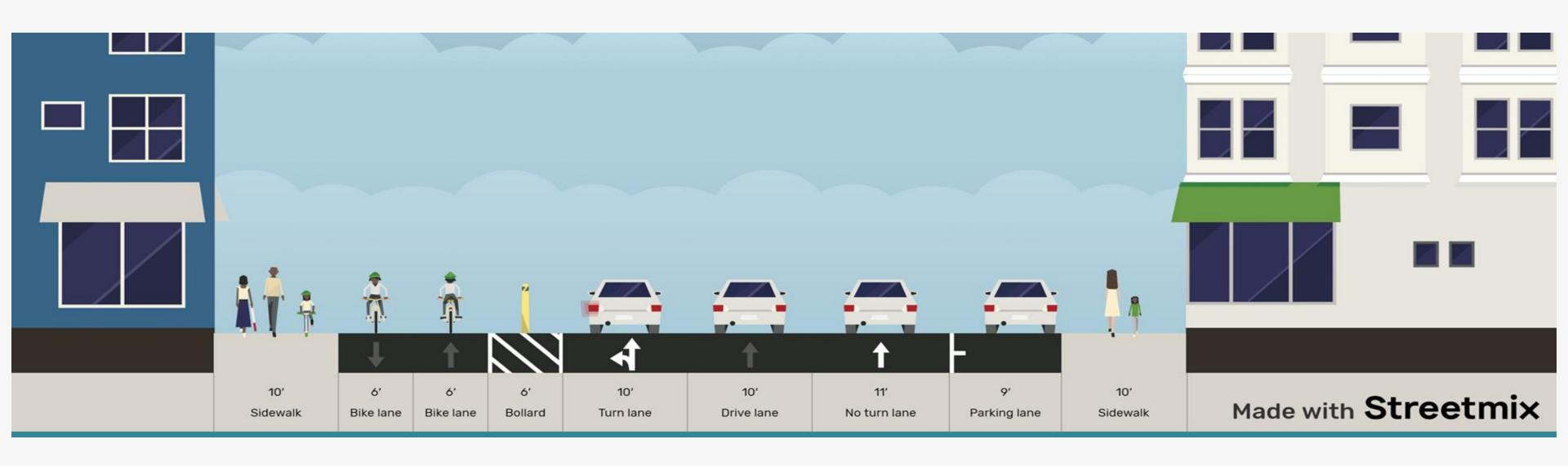
MLK Jr Drive

- **PCI Range**: 16-62
- Plan: 2017 Downtown Atlanta Master Plan; 2018
 Atlanta Transportation Plan; Summerhill BRT
- **Design/Proposed Improvement**: Addition of 2-way cycle track along the south side of street
- Engagement: Stakeholder Meeting on 11/16/22 led by Central Atlanta Progress (CAP)





Proposed Typical Condition for MLK





2 Mitchell St

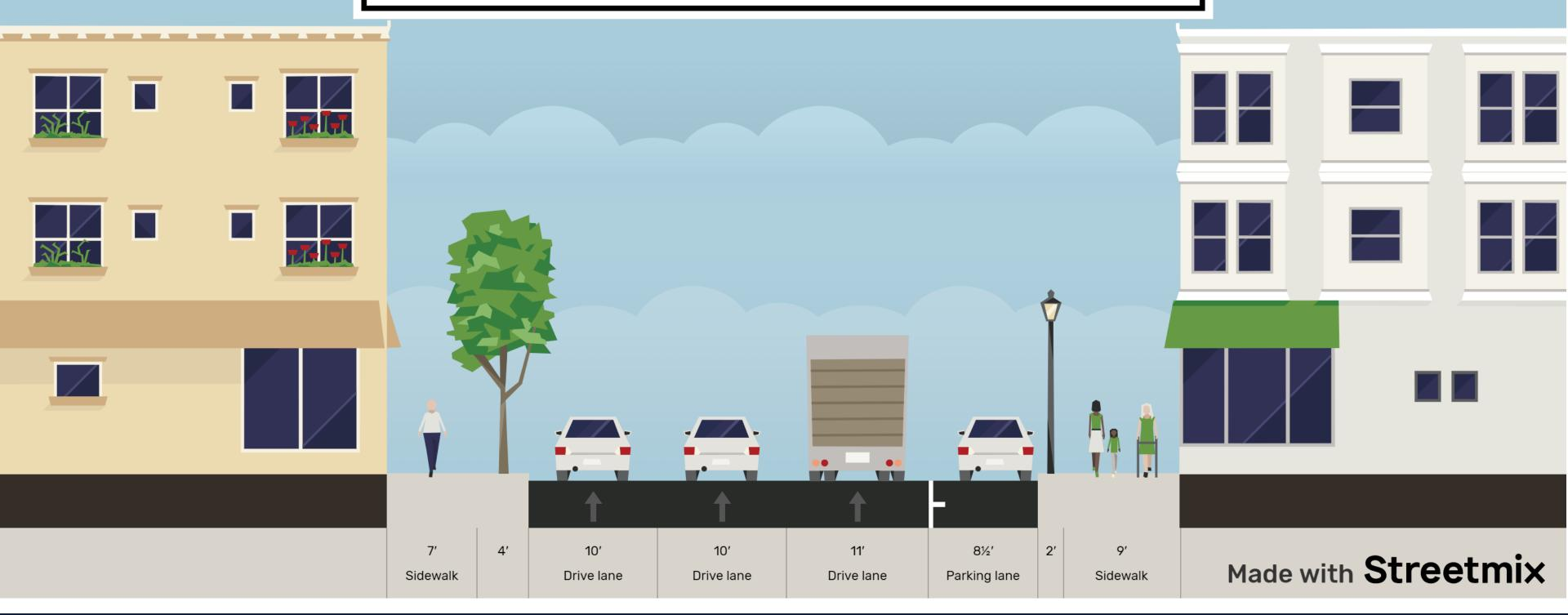
• **PCI Range**: 38-59

 Plan: ATP; Cycle Atlanta 1.0; Downtown Master Plan; Summerhill

 Design/Proposed Improvements: Striping based on MARTA's Summerhill BRT Project (i.e. bump-outs, parking/loading designations, etc.)



Mitchell St - Proposed






SR 154 / Trinity Ave

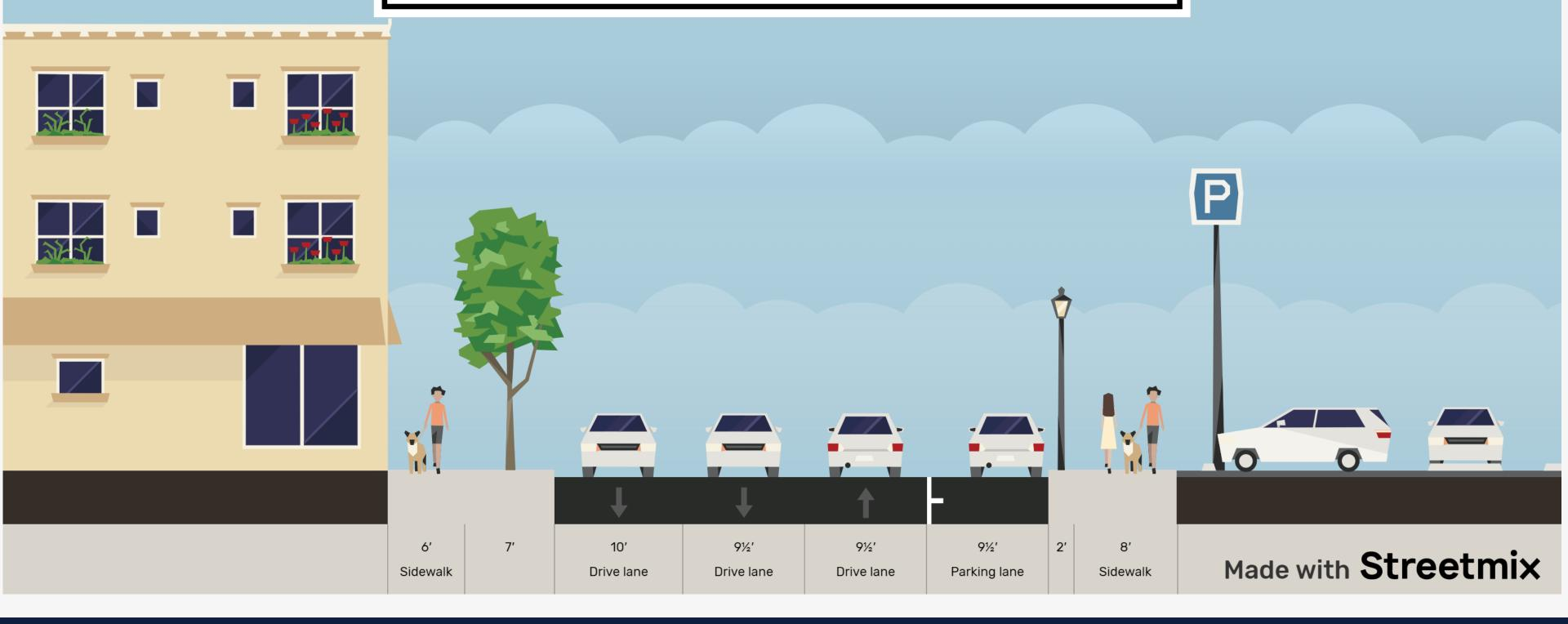
• PCI Range: 57

Plan: Downtown Master Plan

 Design/Proposed Improvements: Striping will be replaced with current condition/design



Trinity Ave - Existing






SR 154 / Memorial Dr

PCI Range: 26-38

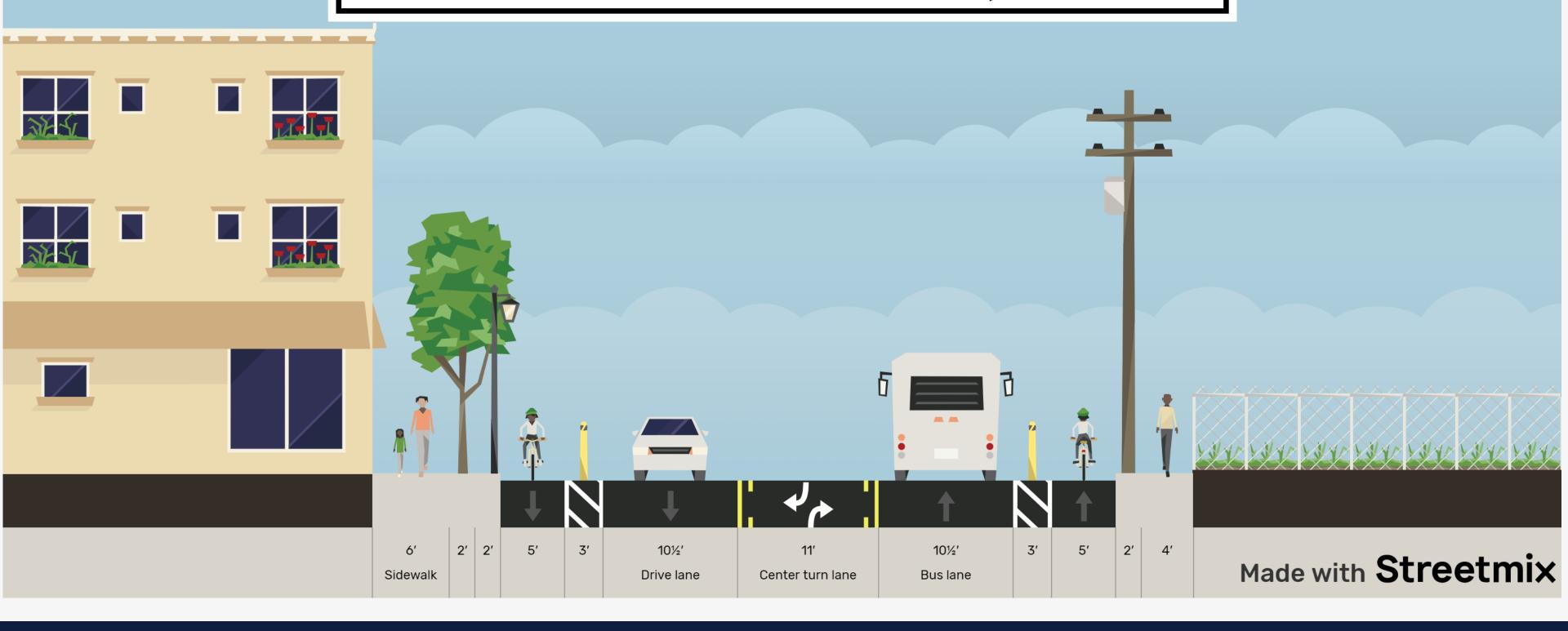
• Plan: Cycle Atlanta 1.0; ATP

Design/Proposed Improvement: Buffered

bi-directional bike lanes

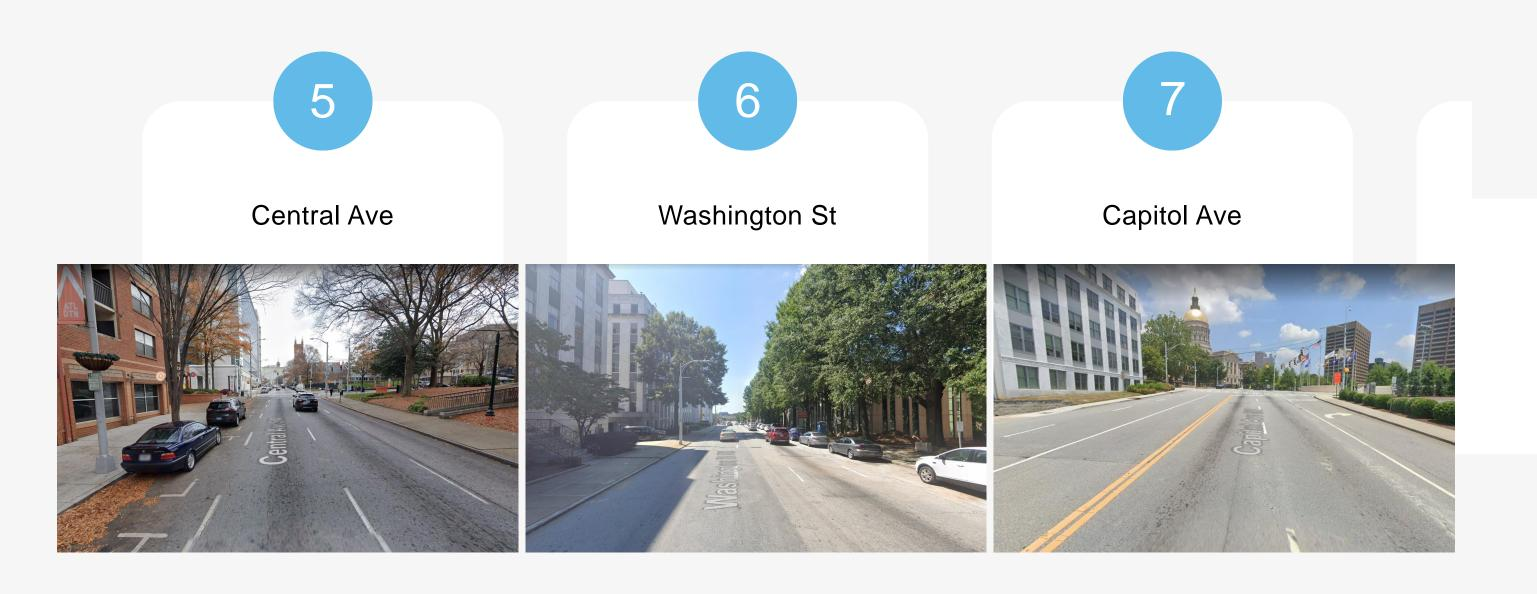


Memorial Dr - Proposed






North/South Streets



Central Ave

- **PCI Range**: 34-56
- Plan: ATP; Downtown Master Plan, Moving Atlanta Forward
- Design/Proposed Improvement:
 Buffered Northbound bike lane







6

Washington St

• **PCI Range**: 49-52

• Plan: Cycle Atlanta 1.0

 Design: Two-Way Cycle Track on the east side of the street was designed by <u>ATLDOT</u> <u>Project #3021</u>.






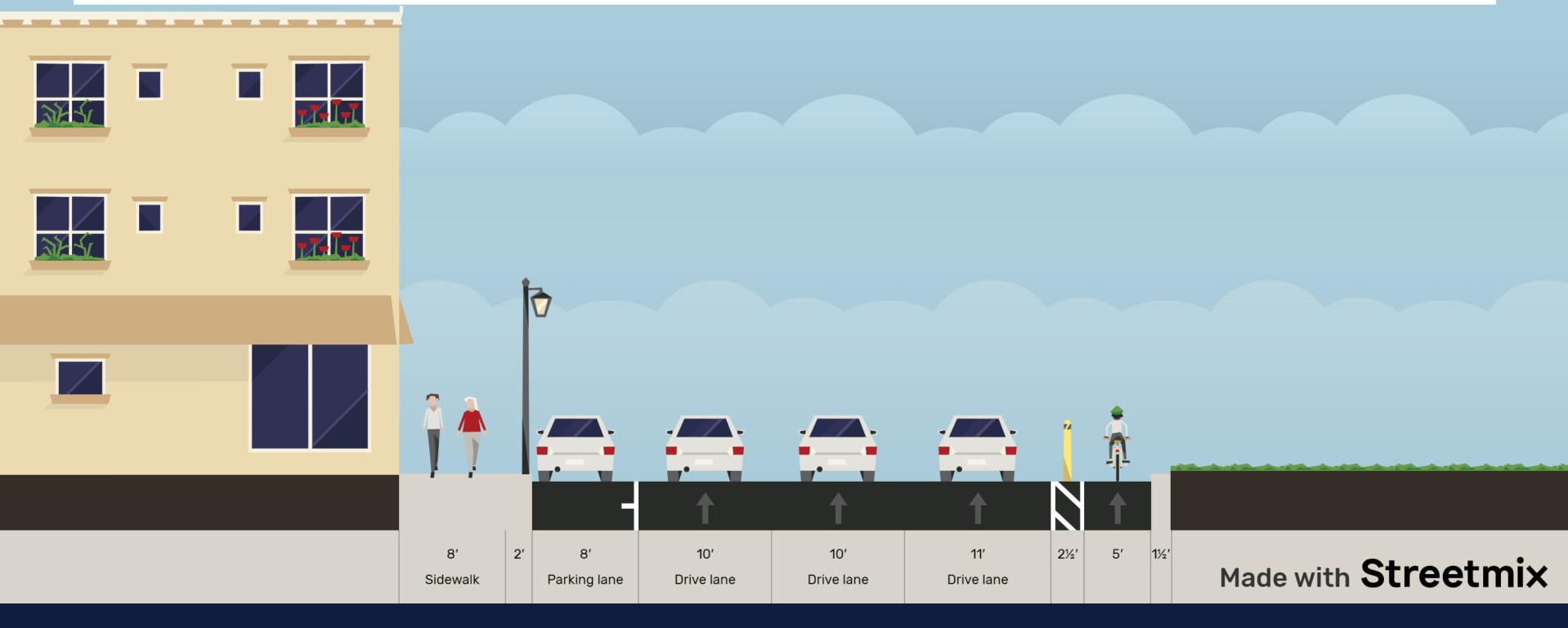


Capitol Ave

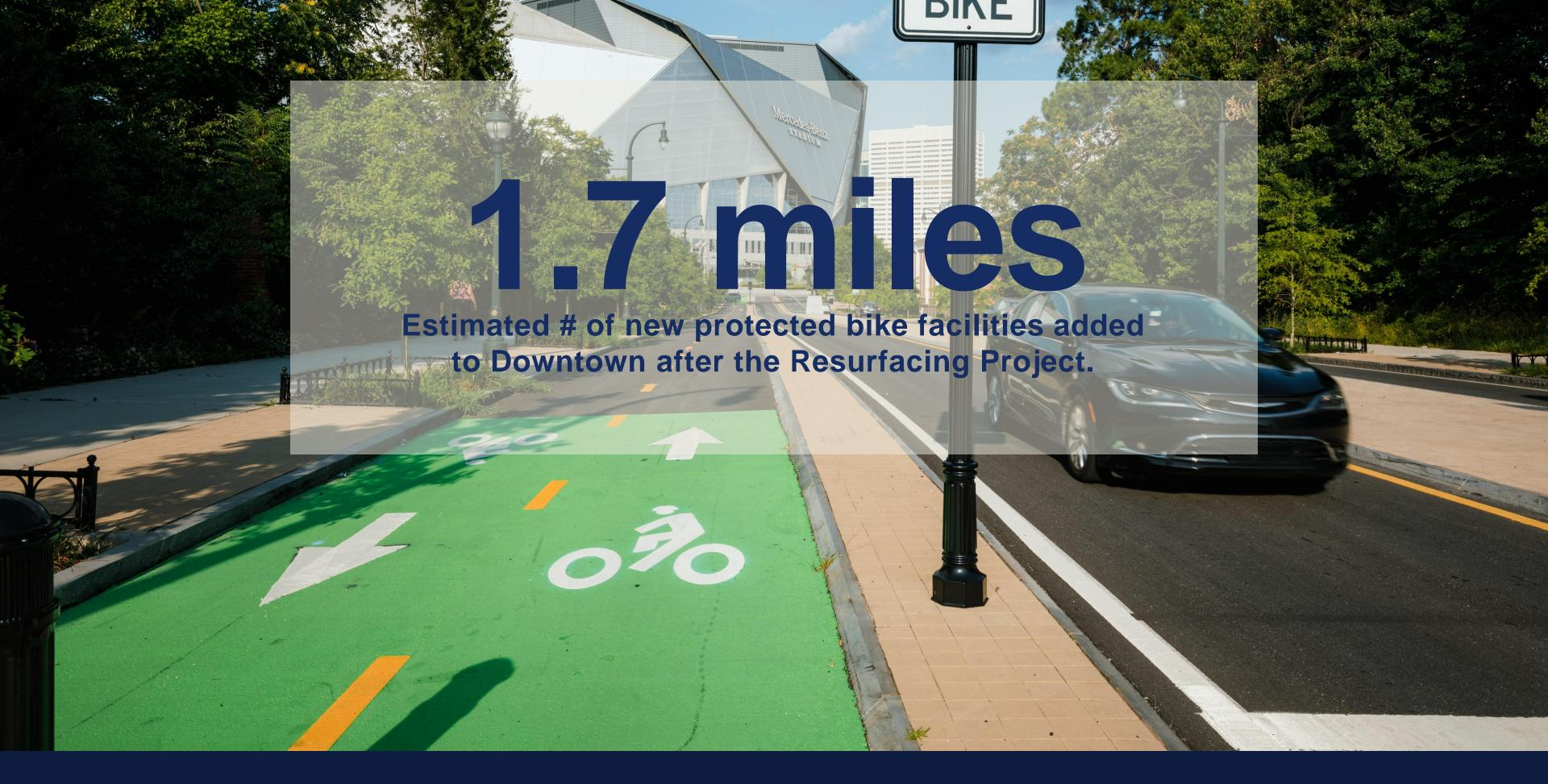
- **PCI Range**: 50-70
- Plan: Cycle Atlanta 1.0 and ATLDOT Cycle Atlanta Project
- Design: Bike lane (from Capitol Square to MLK) and shared lane markings along Capitol Square



Capitol Ave - N of Capitol Sq - Propos...











Resurfacing and temporary striping will begin in November 2022

Stakeholder engagement will occur in November and December 2022

Permanent striping will be installed in Spring 2023



Project Construction Phasing

Phase 1 (Nov. '22)

Phase 1.2 (Dec. '22)

Phase 2 (Early '23)



- Central Ave
- Mitchell St
- Washington St
 - Capitol Sq.
 - Trinity Ave

Paving with 12.5 mm:

Central Ave Mitchell St

Washington St

Capitol Sq.

Trinity Ave.

Milling and Paving

MLK

Memorial

Capitol Ave.



Follow us on social media



City of Atlanta Department of Transportation (ATLDOT)



@ATLDOT



.com/ATLDOT



@ATL.DOT



ATLDOT



